Linguistic macro-areas in Africa: when "boundaries" are areas themselves

Tom Güldemann

Humboldt University Berlin

Max Planck Institute for the Science of Human History Jena

1 Introduction

Level	Space	Time	Sources	Disciplines	Scenarios
Person	Bilingual individual	0-50 years	Recordings, tests, and experiments	Psycho- linguistics	Brain connectivity
Micro	Bilingual community	20-200 years	Recordings and fieldwork observations	Socio- and anthropological linguistics	Specific contact scenarios
Meso	Geographical region	Generally 200- 1000 years	Comparative data; historical sources	Historical linguistics	Global contact scenarios
Macro	Larger areas of the world	Deep time	Typological, genetic, archeo- logical data	Areal typology	Vague or no contact scenarios

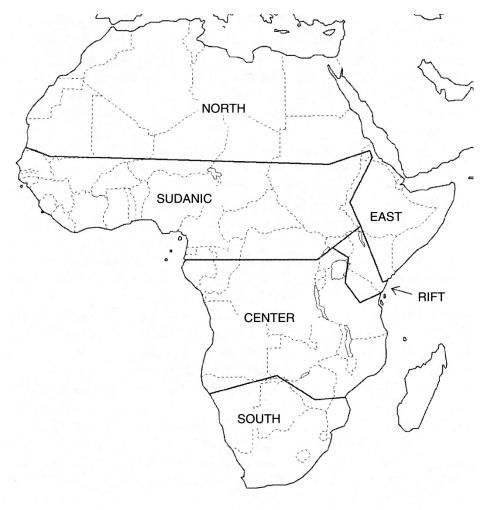
Table 1: Scalar levels in the analysis of linguistic contact (Muysken 2007, 2008: 5)

2 Macro-areas in Africa

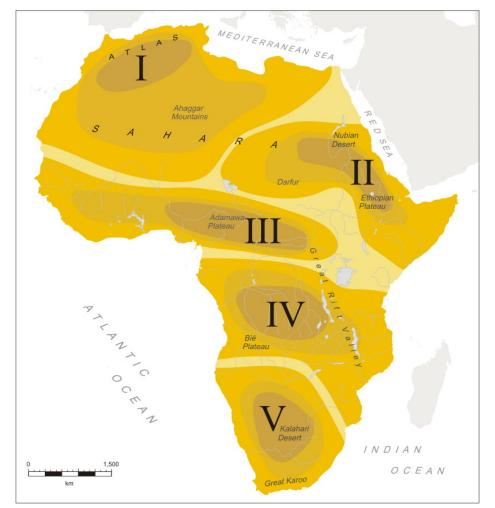
2.1 Recent state of the art

- first more comprehensive research by Greenberg (1959, 1983) and Heine (1975, 1976)
- resumed independently by Güldemann (e.g., 1998, 1999, 2001, 2003, 2005, 2008, 2010) and Clements and Rialland (2008)
- > considerably similar results of proposed macro-areal feature aggregations before recent large-scale colonizations

2.1 Recent state of the art



Clements and Rialland (2008)



Notes: I Sahara spread zone, II Chad-Ethiopia, III Macro-Sudan belt, IV Bantu spread zone, V Kalahari Basin

Güldemann (2010)


2.2 Characteristics of macro-areas

• special conceptualization of the concept of macro-area and its wider territorial environment (Güldemann 2010: 576):


a) no necessary reconstruction of contact history (see Muysken 2007)

- > scenarios crucially include both "horizontal" borrowing through space and "vertical" shift-induced substrate interference through time
- b) no either-or membership of languages/lineages, rather gradient of affiliation
- c) distinction of core vs. periphery: represented by purely symbolic rather than substantive area-internal differentiation by shade
- > no geographically describable, exact area "boundaries", hence represented in indeterminate fashion as quasi-featureless zones

2.1 Recent state of the art



Clements and Rialland (2008)



Notes: I Sahara spread zone, II Chad-Ethiopia, III Macro-Sudan belt, IV Bantu spread zone, V Kalahari Basin

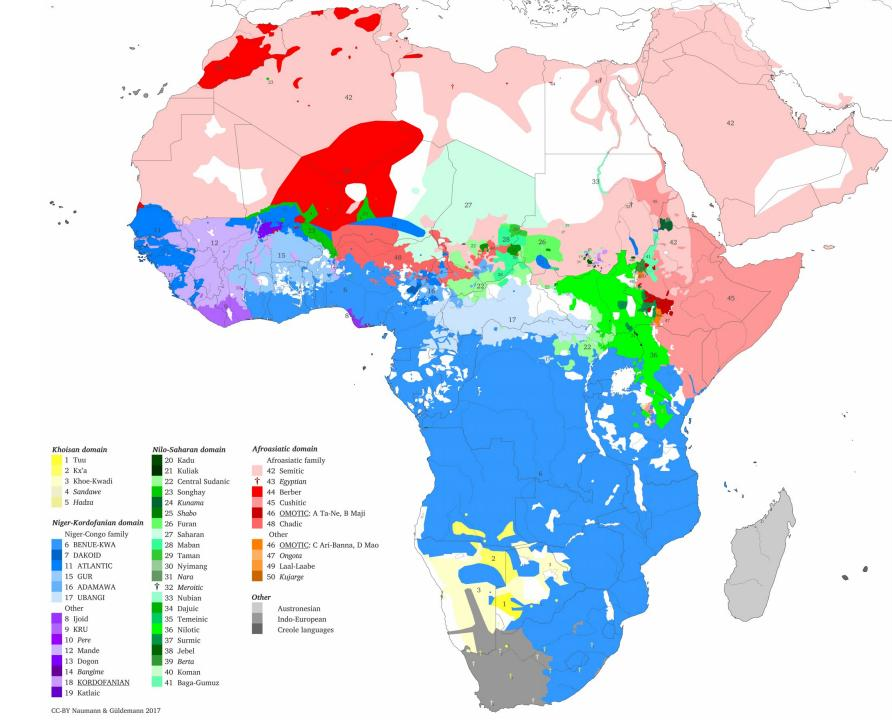
Güldemann (2010)

2.3.1 Genealogical linguistics

- historical interpretation of large-scale areal linguistic patterns is contingent on the genealogical language classification in the given geographical space
- Greenberg's (1963) classification with 4 African "families" widely accepted but not robust (e.g., Campbell and Poser 2008)
- review of state of language classification by Güldemann (forthcoming b), oriented to standard criteria (e.g., Nichols 1996, Campbell 2003)
- > genealogically far more diverse picture (see Map 3, Table A1):
 - 2 large families: Niger-Congo, Afroasiatic
 - 3 intermediate families: Central Sudanic, Nilotic-Surmic, Mande
 - 35+ units (>12 singletons) without convincing affiliation

2.3 An update2.3.1 Genealogical linguistics

Güldemann (forth. b)



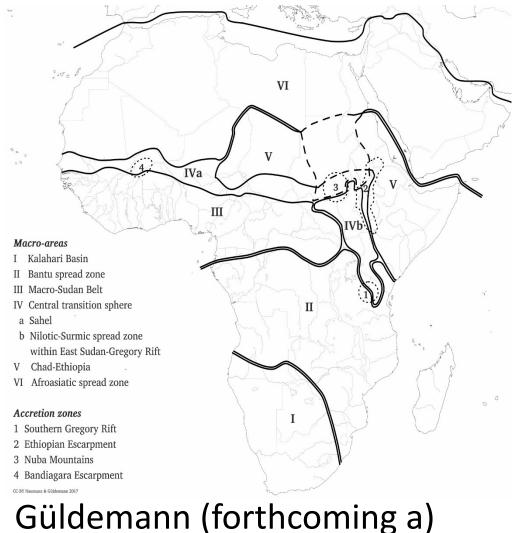
2.3.1 A new macro-areal profile for Afrabia

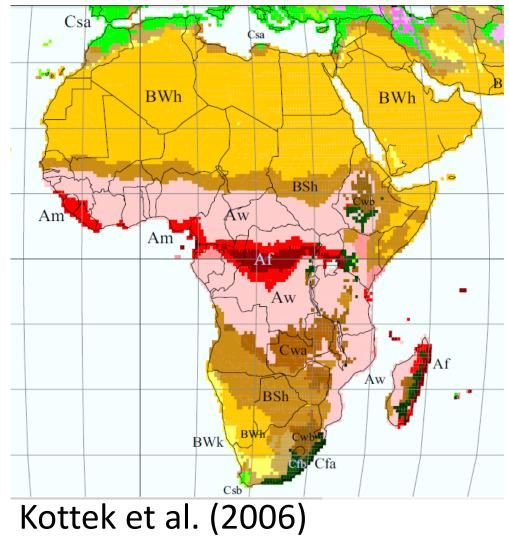
- external separation and internal partition:
- new: continent-sized unit "Afrabia" = Africa + Arabian Peninsula
 - behaves internally as a unit
 - bounded by Southwest Asian transition zone (cf. Haig 2017, Haig and Khan forth.)
- old: two spread zones II, VI vs.

three contact-related macro-areas I, III, V (see Tables A2-4)

• new: transition sphere IV with two subareas (separate III from V/VI

2.3.1 A new macro-areal profile for Afrabia







2.3.1 A new macro-areal profile for Afrabia

- considerable overlap with geographical-climatic macro-conditions (Kottek et al. 2006):
- B = Arid south: I Kalahari Basin
- A = Equatorial: II Bantu spread zone, III Macro-Sudan belt, IVb East Sudan-Gregory Rift
- B = Arid north: IVa Sahel, V Chad-Ethiopia, VI Afroasiatic spread zone
- major caveats:
 - feature distributions to be tested for statistical significance
 - macro-areas only temporal and partly asynchronic snapshots

2.3.1 A new macro-areal profile for Afrabia





3 Macro-areal "boundaries" in Africa

- Güldemann (forth. b) only apparently reverts back to line-like boundaries
- > goal here: determine diverse character of "boundaries" by four test cases that are geographical spaces with their own linguistic dynamics
- to be characterized as follows:
 - a) macro-areal location
 - b) geography
 - c) linguistic ecology
 - d) linguistic structural profile
 - e) population and language dynamics
 - f) "boundary" character

3.1 The Red Sea-Gulf of Aden as a plain boundary

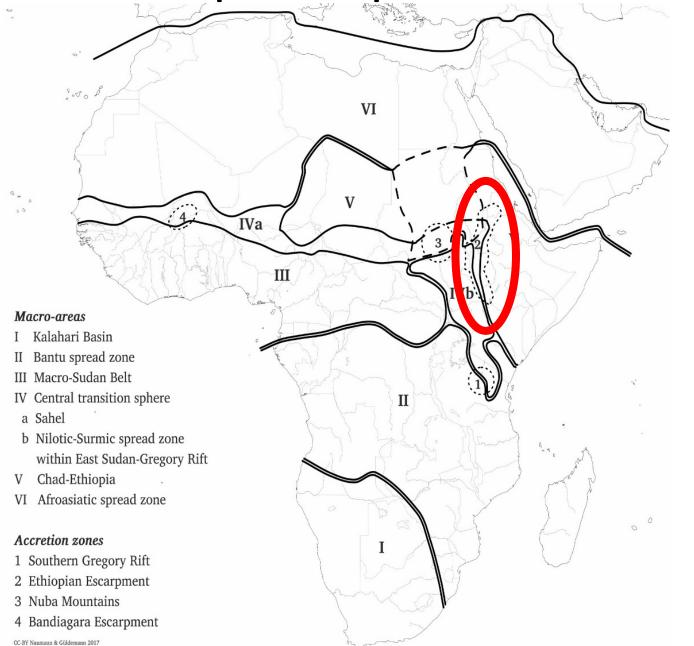


3.1 The Red Sea-Gulf of Aden as a plain boundary

- a) gulf-type ocean water bodies between Horn of Africa and Arabian Peninsula with Bab al-Mandab Strait as one narrowing
- > separates northeastern flank of V Chad-Ethiopia from VI Afroasiatic spread zone
- b) traversable sea containing a few small islands
- c) n.a., without major settlement except for one geographically peripheral island with separate South Arabian language Soqotri

3.1 The Red Sea-Gulf of Aden as a plain boundary

- d) n.a. (Soqotri = canonical South Arabian)
- e) South Semitic crossing from Arabia into Horn of Africa as major population event
- shift of colonizing Semitic to local Ethiopian profile primarily due to substrate interference from (remotely related) Cushitic languages
- > shift-induced emergence of Ethiosemitic
- hardly any affinities between macro-areas beyond genealogical isoglosses of Semitic-Cushitic (cf. Simeone-Senelle & V. 2006)
- f) quite canonical "boundary" between two macro-areas in terms of both geography and linguistics



- a) longitudinal transition zone between the Ethiopian Plateau and the western lowlands stretching from Eritrea in the north to the northern edge of Lake Turkana in the south
- > separates one part of eastern flank of V Chad-Ethiopia from Nilotic-Surmic spread zone as part of IVb East Sudan-Gregory Rift
- b) marked escarpment topography entailing altitude differences and including partly preserved lowland and montane rainforests
- also traced by national borders between Eritrea+Ethiopia and Sudan+South Sudan
- nevertheless, no real barrier for population movement

Nara Mao 55 Kunama Shabo Jebel Ari-Banna Berta Ongota Koman Kuliak Baga Nilotic and Surmic Afroasiatic CC-BY C.Naumann 2017

Note: white areas = water bodies, uninhabited or other languages not of concern

- c) exceptionally high ethno-linguistic diversity (cf. Bryan 1945):
- arguably exceeds that of the Nuba Mountains in the south of Sudan
- mostly endemic "remnant" lineages (Grottanelli 1948, 1966)
- > linguistic accretion zone in terms of Nichols (1992, 1997)

Lineage type	Eastern "face" with head-final syntax	Western "face" with head-initial syntax	No.
Endemic isolate	<i>Kunama,</i> ? <i>Nara,</i> Mao, <i>Shabo,</i> Ari-Banna, <i>Ongota</i>	Jebel <i>, Berta,</i> Koman, Baga	10/9
Endemic isolate in larger family	Ta-Ne + Maji (of Afroasiatic) <i>,</i> <i>Nara</i> (?of Wadi Howar)	-	2/3
Colonizing	Cushitic (notably Oromo) (of Afroasiatic)	Arabic (of Afroasiatic); Nilotic-Surmic	3
Unclassifiable	- Dima of Bottegò, Dume, Funj, (Gule Gomba, Mangio, Tamma*	7

Notes: *Single language*, * syntax unknown, **Core with few external structural links**

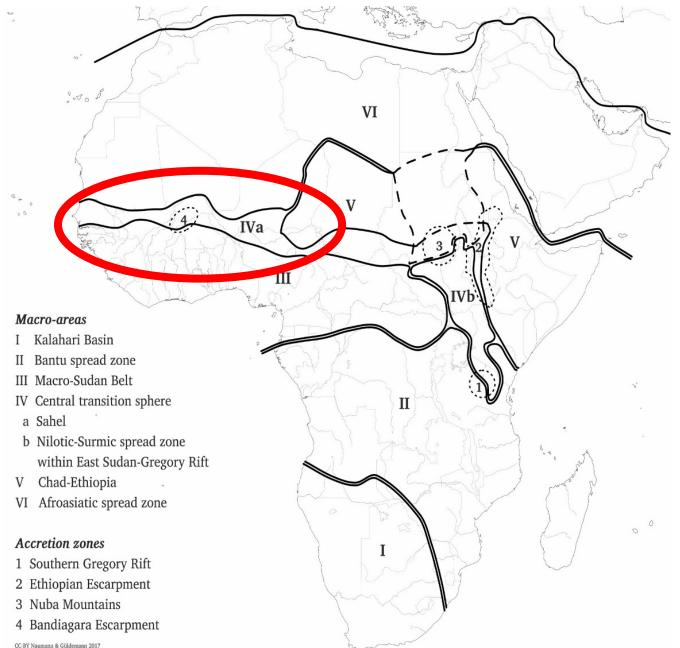
 Table 2: Linguistic lineages of the Ethiopian Escarpment

Nara Mao 55 Kunama Shabo Jebel Ari-Banna Berta Ongota Koman Kuliak Baga Nilotic and Surmic Afroasiatic CC-BY C.Naumann 2017

Note: white areas = water bodies, uninhabited or other languages not of concern

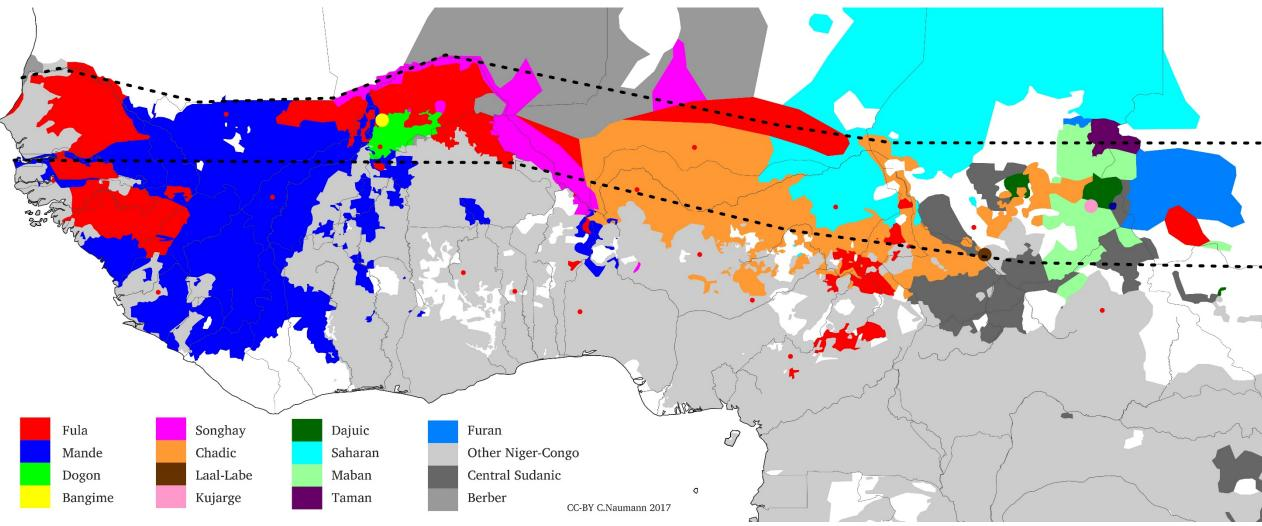
d) Bryan (1945): "linguistic no-man's land", today poorly documented

- high structural diversity across various local lineages
- "janus-headed" orientation with eastern and western "face":
- e) intensive population and language contact and partly movement
- > confusing ethnic categorizations (cf., e.g., James 1981, Küspert 2015)
- Encroachment both "downhill" and "uphill"
- > no obvious trend of dissolving the wider linguistic east-west divide
- f) relatively well defined geographical profile due to topography
- core marginalized "spillover" of eastern and western neighborhood
- > robust "boundary" between two macro-areas shapes Chad-Ethiopia



 a) wide territorial band spanning from the Atlantic eastward, geographically up to Ethiopian Escarpment but linguistically with fuzzy picture east of Lake Chad > focus on western part

- > separates northern flank of III Macro-Sudan belt from VI Afroasiatic spread zone
- b) marked by climatic conditions (cf. BSh in Kottek et al. 2006)
- no shape-tracing or interruptive topographic landmark(s) but locally important physical features - from east to west: Bandiagara Escarpment, Niger River bend, Lake Chad Basin
- no barrier for crossing and other movement, but like a movementconducive corridor (Fula!)




Note: white areas = water bodies, uninhabited or other languages not of concern

- c) linguistically diverse but over a large territory
- diversity level intermediate between neighboring macro-areas
- vehiculars: Fula, Manding, Zarma, Hausa, Kanuri
- several lineages with presence in neighboring macro-areas
- from Lake Chad eastward lineages of Chad-Ethiopia and Macro-Sudan

Lineage type	Head-final syntax	Head-initial syntax	No.
Endemic isolate	Dogon	Bangime, Laal-Labe, Kujarge, Dajuic	5
Also in VI	-	Songhay	-
Also in III	(Mande)	Fula of Niger-Congo, Songhay, Chadic	4
Aligned in East with other area	V: Saharan, Maban, Taman, Furan	III: Central Sudanic, other Niger- Congo	4
Unclassifiable	Mige, Mimi of Decorse, Mimi of Nachtigal		

Notes: Single language, Lineage with diversity according to macro-area

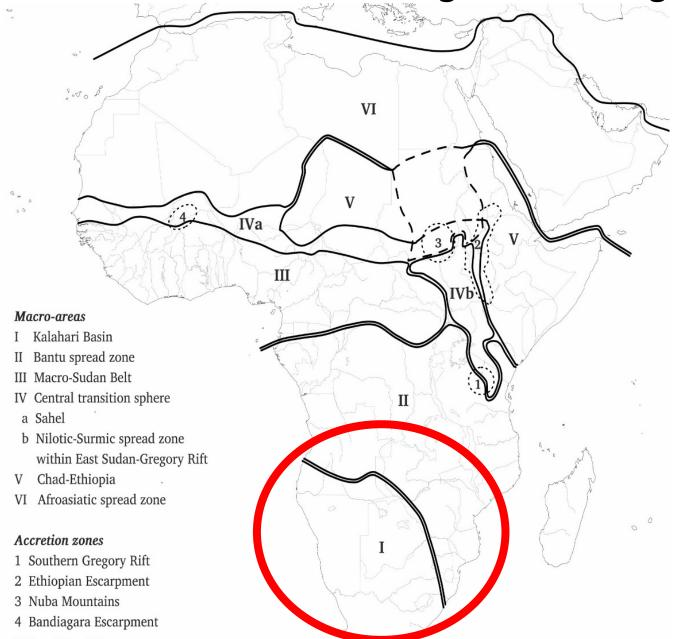
Table 3: Linguistic lineages of the Sahel (Güldemann forthcoming b)



Note: white areas = water bodies, uninhabited or other languages not of concern

d) no area-wide features and moderate structural diversity

- multiple macro-areal presence of lineages correlates with profile
- e) considerable dynamics, notably by "active" languages
- latitudinal expansions and interaction: Fula, Manding, Songhay, Hausa
- > large empires partly replacing each-other chain of contact settings
- longitudinal immigration from north vs. emigration southward
- topographic landmarks as internal contact foci: Lake Chad Basin
- f) differs from neighborhood by linguistic ecology and lack of unity
- climatically induced by latitude gradience (Güldemann and Ha. forth.)
- > permeable/dissolvable transition zone between other latitude areas



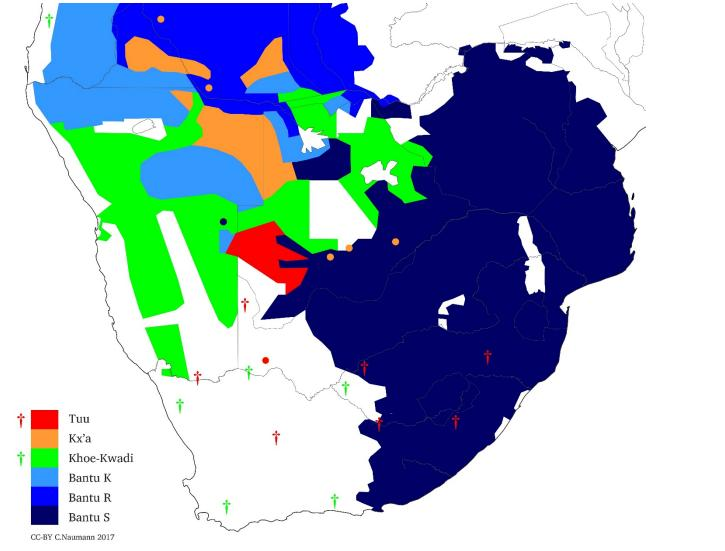
CC-BY Naumann & Güldemann 2017

- a) traces the south(west)ern border regions of Angola, Zambia, Zimbabwe and then south through eastern part of South Africa
- > "separates" I Kalahari Basin from II Bantu spread zone

!!! synchronically no discernible line-like boundary, instead a patchwork where Bantu (and Afrikaans in the southwest) increasingly engulfs "Khoisan" whose rough extension is merely reconstructed by the idealized boundary in Map 2

b) no salient topographical and environmental barriers

 localized climatically induced differences: various hyper-arid zones in the interior and along west coast, differential rainfall regimes in the South African Cape region (subsistence barrier for Bantu)



Note: white areas = water bodies, uninhabited or other languages not of concern


c) moderate ethnolinguistic diversity

- some languages widespread but with low population density

Lineage type	List	No.			
Endemic isolate	Tuu, Kx'a	2			
Presumably colonizing	Khoe-Kwadi	1			
Colonizing	Bantu of Niger-Congo (of different zones K, R, S); Afrikaans	2			
Table 1: Linguistic lineages of the Bantu-"Khoisan" frontier (Güldemann forth. h)					

Table 4: Linguistic lineages of the Bantu-"Khoisan" frontier (Güldemann forth. b)

d) no unifying structural profile (substrate features in colonizing lineages only sporadic, see Güldemann and Fehn 2017)



Note: white areas = water bodies, uninhabited or other languages not of concern

e) Bantu replacing "Khoisan", as Khoe with Tuu and Kx'a before

- Bantu fragmentation: selective migration, territorial leapfrogging
- latest phase of general process submerging other larger macro-areas:
 - possibly "Southern High Africa" = southern + East Africa (cf. Güldemann 2010)
 - "Southern Africa" = Kalahari Basin + Southeastern Bantu) (cf. Clements & Rialland 2008, Naumann 2016)

f) hardly any "boundary" character (contra "front(ier)" terminology)

> geographically unstructured, moving frontier of a spread zone that replaces a macro-area (itself possibly spread zone before)

4 Macro-areal "boundaries": a summary

"Boundaries" of macro-areas:

- hardly ever "separate" in the literal sense but rather are permeable/ traversable to different degrees
- are typically not static but rather (highly) dynamic
- are recurrently not just by-products of neighboring macro-areas but actively interact with them, partly propelled by own internal forces
- are typically not "line-like" but rather represent areas themselves that seem to differ from other macro-areas first of all by the lack of internally defining linguistic signatures

4 Macro-areal "boundaries": a summary

- all above characteristics arguably determined first of all by variably marked geographical differentials with respect to both their adjacent macro-area and between each other - this in a scalar fashion:
- I irregular topographical barriers of varying degrees of permeability:
 - substantial water body 3.1 Red Sea-Gulf of Aden
 - altitude distinction 3.2 Ethiopian Escarpment
- II regular (latitudinal) climate pattern with typically gradual transition:
 - 3.3 Sahel
 - 3.4 Bantu-"Khoisan" frontier

III neither I nor II neither area nor boundary

Are there similarities , if metaphorically, to boundaries in contexts of smaller scales?